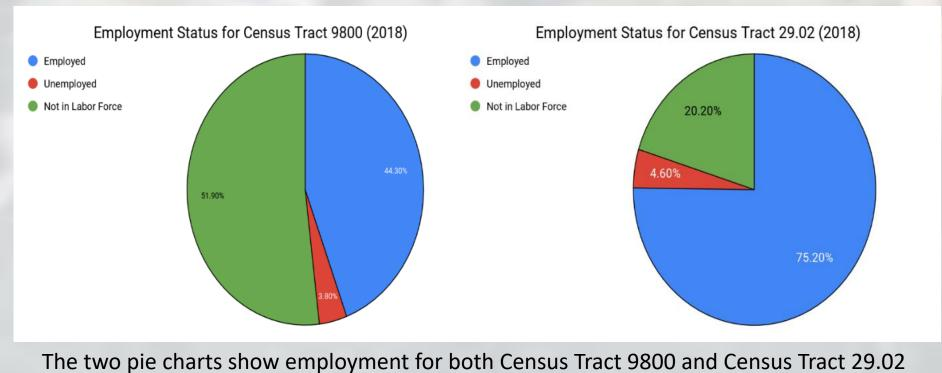


# Socioeconomic Profile

Data shows that the surrounding areas hold high educational attainment and unemployment remains under 5%.



for 2018.

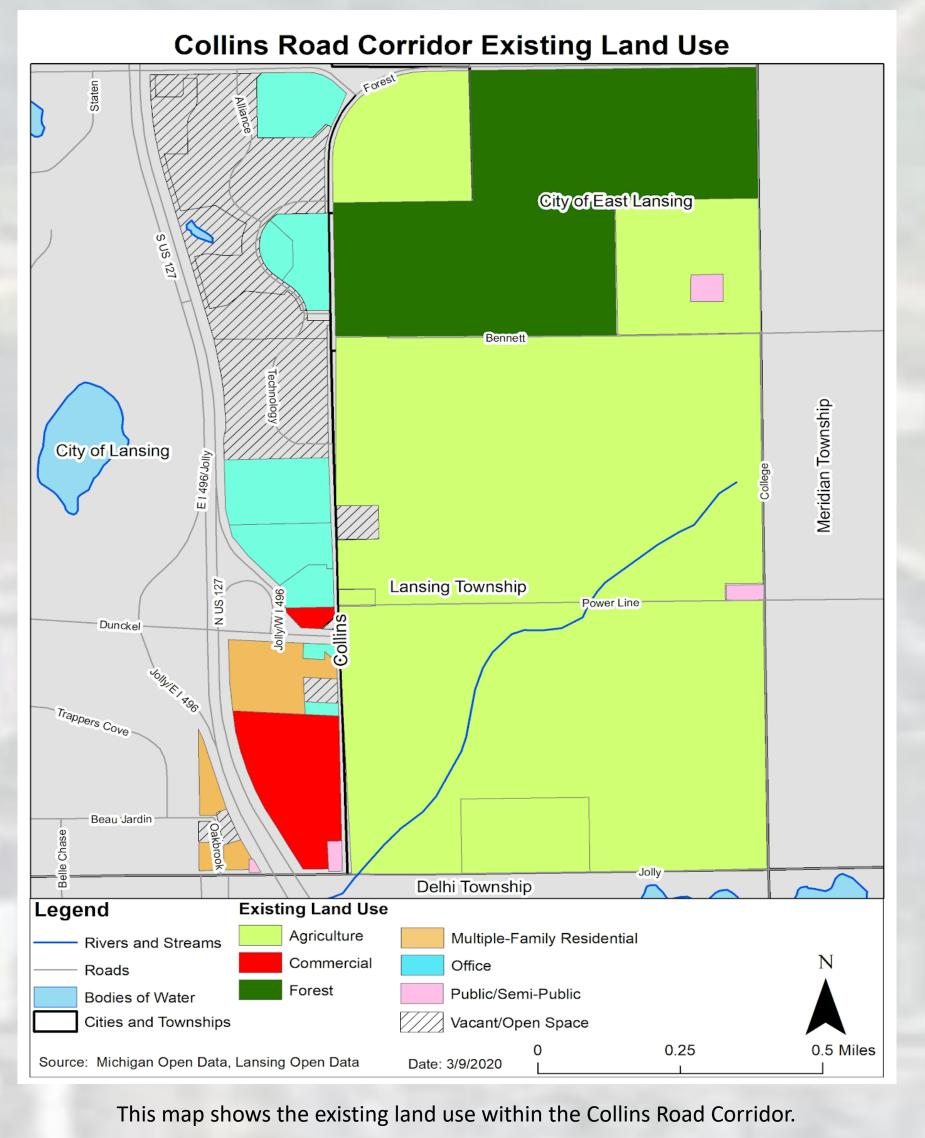
#### Educational Attainment for Population 25 Years and Over: 2018

2018 Education Attainment	Census Tract	Census Tract	Ingham
	29.02	9800 (MSU)	County
Less than High School	1.6%	20%	7.3%
High School Graduate	16.5%	13.3%	21.7%
(Incl. Equivalency)			
Some College	16.6%	13.3%	32.5%
Bachelor's Degree	28.0%	53.3%	20.9%
Master's Degree or Higher	37.4%	0.0%	17.7%
This chart shows advectional attainment for Consus Tract 20.02. Consus Tract 0.000, and			

This chart shows educational attainment for Census Tract 29.02, Census Tract 9800, and Ingham County for 2018.

# Land Use

The area's land use is largely professional office space and university-owned agricultural land.




# Collins Road

# Corridor Study


Alexander J. Bahorski, Noah G. Bussell, Jada Tillison-Love, Saviay Vue

# Introduction

The goal of this project was to complete a corridor study of the Collins Road Corridor, a 1.5-mile stretch between Forest Road and Jolly Road along the south end of the Michigan State University campus. Collins Road forms a border between East Lansing, the City of Lansing, Lansing Township, and Delhi Township. The impetus of this project was to analyze and guide development into a successful High-Tech Research and Medical Corridor. This includes the new McLaren Hospital and apartment complex on Dunckel Road.




McLaren Health System's new \$601 million medical complex under construction (above)



This image shows the sign fo the University Corporate **Research Park** 

### Process

- Hold design and visioning sessions
- Establish Corridor Improvement Authority
- Develop a cooperation agreement between noted municipalities



This image shows an example of a public art installation.

# Marketing & Branding

- Explore creating a corridor brand image or logo
- Consider creating a marketing Plan



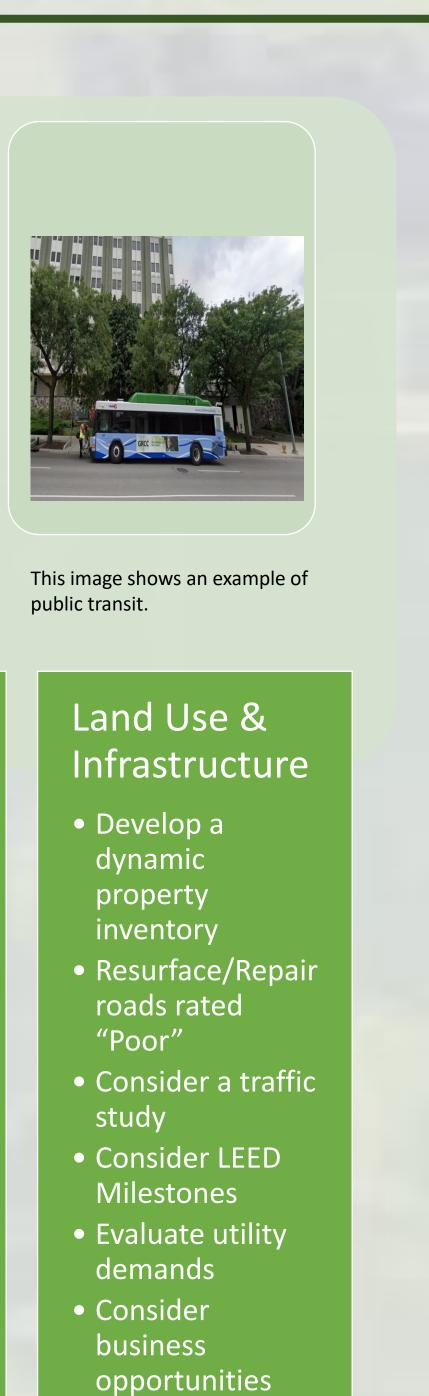
The image shows an example of streetscaping amenities from the Cass Avenue Corridor in Detroit, Michigan

## Design

- Improve amenities and streetscaping
- Implement stormwater management
- Establish a series of wayfinding signs

# Recommendations



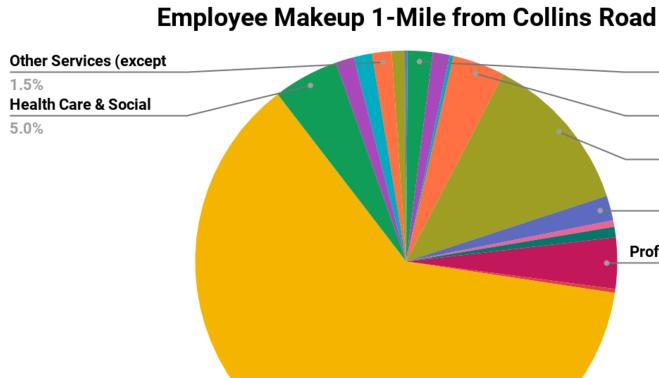


based on

demands

## Market Analysis

Services comprised the dominant Educational employee makeup within a 1-mile buffer around Collins Road which can be attributed to the area's proximity to Michigan State University and Lansing Community College



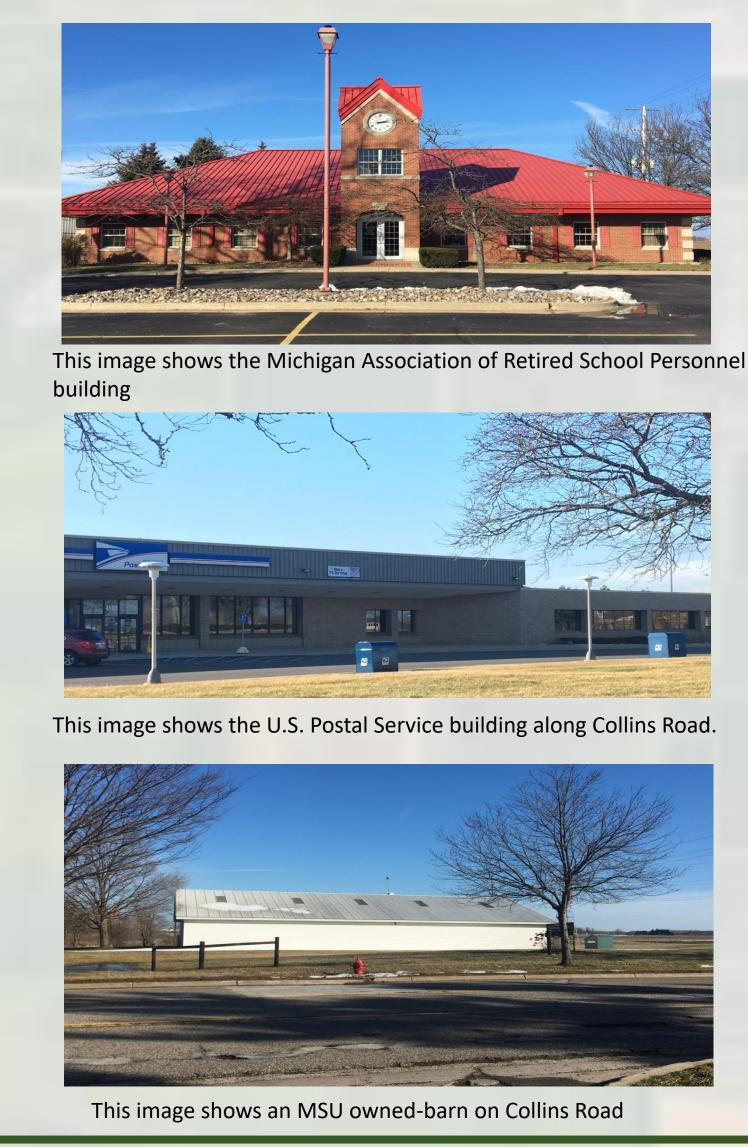
This pie chart shows the employee makeup within one mile of Collins Road.

**Educational Services** 

62.2%

# Parcel Inventory

Of the 32 parcels inventoried, twelve parcels scored "Exceptional," eight scored "Above Average," and one scored "Average," with none scoring "Fair" or "Poor"



Construction 1.9% Retail Trade 4.0% ransportation & 12.3% Information 1.9%

